# **Survey Participation**

Group		Memberships:	2010/11	2011/12		
Goulburn Murray Landcare Network						
1	Arcadia and District		72	15	▼	
2	Bunbartha Kaarimba district	Landcare Group	15	26	<b>A</b>	
	Girgarre/Stanhope Landcare	Group	10			
	Goulburn Valley Tree Group		19			
1	Katandra West Landcare Gro	ир	6	10	<b>A</b>	
	Koyuga Kanyapella Landcare	Group	12			
	Undera Landcare Group		15			
3	Echuca Landcare Group		17	21	<b>A</b>	
3	Kyabram Urban Landcare Gro	oup	21	23	<b>A</b>	
	Strathallan Landcare Group		25			
3	Wyuna Landcare Group		22	22		
	Cornella Implementation Cor	nmittee				
2	Dhurringile & District landcar	e Group	44	40	▼	
	Muckatah Landcare Group			7		
2	Harston Landcare Group			15		
1	NW Mooroopna Landcare Gr	oup		20		
2	Shepparton/Mooroopna Urba	an Landcare Group		40		
3	Congupna Tallygaroopna Lan	dcare Group		28		

Gecko CLaN					
4	Burnt Creek Landcare Group	120	120		
5	Euroa Arboretum	80	120	<b>A</b>	
	Euroa Environment Group	37	-		
	Gooram Valley Landcare Group	135	-		
3	Longwood East Landcare Group	35	35		
3	Molyullah Tatong Landcare Group	35	50	<b>A</b>	
4	Sheep Pen Creek Land Management Group	52	180	<b>A</b>	
3	Strathbogie Tableland Landcare Group	50	45	▼	
	Swanpool Landcare Group	31	-		
	Warby Range Landcare Group	140	-		
3	Warrenbayne Boho Landcare Group	52	50	▼	
	Yarrawonga Urban Landcare Group	15			
3	Balmattum Sheens Creek landcare Group	30	20	▼	
2	Goomalibee Landcare group	16	20	<b>A</b>	
	Nagambie Landcare Group	52	-		
2	Greytown Costerfield landcare Group	-	35	<b>A</b>	
	Dookie Land Management Group	-	-		
	Creightons Creek Landcare Group	-	-		
	Devenish Goormbat Landcare Group	-	-		
	Minjambuta Landcare Group	-	-		

Up2Us Landcare Alliance					
Ancona Valley landcare Group	30				
Delatite Landcare Group		55			
Howqua Valley Landcare group	31				
Bonnie Doon Landcare Group					
Upper Broken River Landcare Group	31				
Fords Creek Landcare Group					

Gı	roup	Memberships:	2010/11	2011/12	
Soi	uth West Goulburn Landc	are Network			
3	Glenaroua Land Managemer	it Group	42	42	
3	Nullavale Pyalong west Land	care Group		83	
4	Sunday Creek Dry Creek		37	77	▲
2	Willowmavin Landcare Grou	p	18	20	▲
	Reedy Creek Landcare Group	)	30		
	Tallarook Landcare Group		30		
3	Dabyminga Catchment Coop	erative		54	
3	Mitchelle and Surrounds Equ	ine Landcare		15	
	Broadford Land Managemen	t Group			

**Hughes Creek Catchment Collaborative** 

Up	per Goulburn Landcare Network			
3	Kinglake Landcare Group	22	30	
4	Merton Landcare Group	53	50	
	Mt Pleasant Reserve Committee	12		
5	Strath Creek Landcare Group	64	130	
1	UT Creek Maintongoon Landcare Group	12	12	
4	Yea River Catchment Group	42	72	
4	Yea Wetlands Committee	70	60	
3	Molesworth Rail Park Committee	30	20	
5	Flowerdale Primary School Junior landcare		30	
4	Murrindindi Climate network		30	
3	Yellow Creek Dairy Creek Landcare group		14	
3	Kinglake Scouts Junior Landcare		40	
2	Friends of the Marysville Walks		12	
3	Home Creek Spring Creek Landcare group		23	
4	Burge Family Reserve Committee of Management		5	
	Eildon Landcare			
	South Cathedral Landcare			
5	King parrot Creek Environment Group		30	

Ne	tworks			
4	Broken Boosey CMN	560	680	•
4	Whroo Goldfields CMN	130	180	▲
4	South West Goulburn landcare Network		10	
4	Broken Catchment Landcare Network – Gecko		1277	
4	Lower Goulburn CMN	60	100	▲
4	Up2Us Landcare	9	9	
5	Strathbogie Ranges CMN	12	135	▲
4	Hughes Creek Catchment Collaborative	255	200	▼
6	Upper Goulburn Landcare Network	24	9	▼
6	Goulburn Murray Landcare Network		35	

TRAJECTORY:


• Increased Members

Decreased Members

#### **GROUP HEALTH:**

- **5** Trail blazers
- 4 Rolling along smoothly
- 3 Moving forward
- 2 Struggling along with the same dedicated core
- 1 Just hanging on





Chair
Upper Goulburn
Landcare Network

Jahn laing

John Laing Chair Goulburn Murray Landcare Network



# Goulburn Broken Community Natural Resource Management

# Annual Report 2011-12

This is the fifth annual Goulburn Broken Community Natural Resource Management (NRM) report card. This report is completed by the Goulburn Broken CMA on behalf of the community, to describe all of the great work done by our volunteer based groups. The report provides stakeholders, investors and the NRM community an overview of its achievements over a 12 month period.

Response to the survey is voluntary, this year 55 of our 90 groups and 10 of our 12 networks contributed information.

In 2011-12 the community NRM groups of the GB CMA managed to leverage an additional \$1.8 million into our catchment. This coupled with investment from the Department of Sustainability and Environment – Victorian Landcare Program of \$311k for on-ground works, has allowed our community groups and networks to deliver a substantial on-ground works and education program. Much of this investment has been possible thanks to the hard work of the network facilitators who work alongside our many volunteers to make community NRM a major success in the GB CMA.











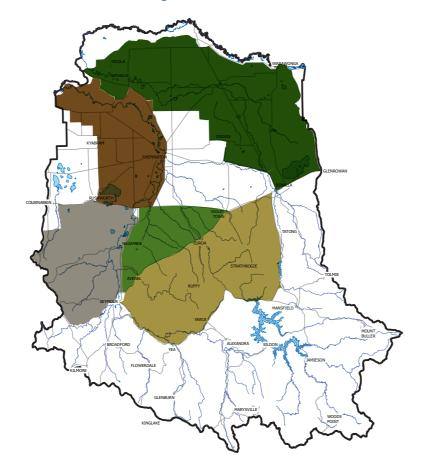


# **Our Landcare and Conservation Management Networks**

### **Landcare Networks:**



## **Conservation Management Networks:**



#### Goulburn Murray Landcare Network

Number of groups:

Responding groups:

Responding group

**Future Farming forum** with 120 participants

#### Gecko CLaN

Number of groups: 20 (Including Granite Creeks Project)

Responding groups:

Responding group 625

Highlight:

Continuation of the Pasture Cropping

Number of groups:

Responding groups:

Responding group members: 220

Lower Goulburn

Highlight:

Integrated pest plant

# **Granite Creeks**

Program

## Up2Us Landcare Alliance

Number of groups:

Responding groups:

Responding group members:

Highlight:

Reinvigorating the local

# South West

Landcare Network

Number of groups: Number of groups:

Responding groups: Responding groups:

Responding group

Rabbit Ripping Project

Responding group 291

Highlight: Farm Blitz Project Continuation of the

#### Hughes Creek Upper Goulburn Landcare Network <u>Collaborative</u>

Number of groups:

Responding groups:

Responding group members: 558

Highlight:

Volunteer engagement through the Fire Recovery Project

# **Highlights**

- 1. Total Funding Leveraged in 2011/12 was \$1,800,000 (Note: some of these projects span
- 2. On-ground outputs for the year across all groups:

- Revegetation: 392Ha

- Weed Control: 568Ha

- Rabbit Control: 216Ha - Fox Control: 30,541Ha

- Next Box Building/Monitoring: 1,600

- Fencing: 126Ha.

- 3. Only 9 of the responding groups engaged with indigenous groups (5 Taunguraung, 1 Dja Dja Warrung, 3 Yorta Yorta).
- 4. Over the 2011-12 year our community NRM groups engaged and delivered educational information to 5960 students
- 5. We produced 32 different newsletters and delivered these to 4552 households using a variety of methods on average 4 times a year.
- Our groups and networks met between once and fifteen times a year. On average they met on 6 occasions across the year, to plan and implement works and activities. 669 volunteers are involved in these meetings donating at least 1,500 hours to the cause.
- 7. Our community NRM groups and networks have 4476 members. Membership is determined by various means however 63% of our groups have an annual membership fee which on average is \$20.
- Geographic operation of groups:

- Rural: 82%

- Urban Fringe: 10%

- Urban: 5% - Other: 3%

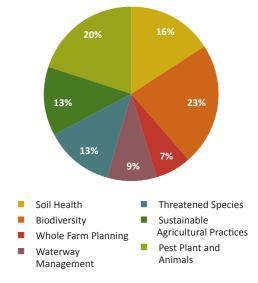
9. Group Governance:

- Registered For GST: 59%

- Incorporated: 83%

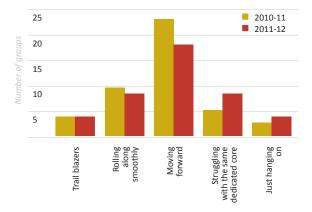
- Public Liability Insurance: 90%

10. Our Community NRM groups held 40 field days that attracted the attendance of 4847 individuals covering a wide variety of topics

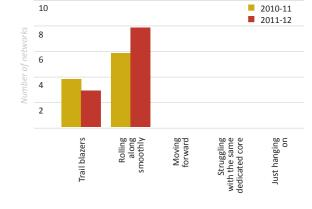


Note: Many Field Days covered multiple topics.

# **Group Health**



## **Network Health**



# **Longwood Plains**

# Number of members:

Formulating the CMN Committee

#### **Broken Boosey** CMN

680

Number of members: Number of members: 100

# Highlight:

Beating Weeds on the Success of our Broken Boosey project community information sessions

### Strathbogie Ranges CMN

Number of members: 135

# Highlight:

75ha of native vegetation protected and strong community involvement

# Whroo Goldfields

Number of members: 180

Highlight:

Highlight:

Yellow Gums and Goldfields project