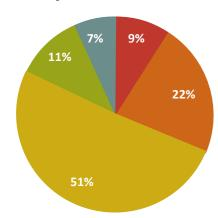
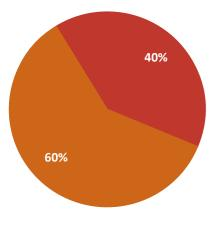
# **Highlights**

- 487 people contributed 2,828hrs to control weeds across 84,097ha of the Goulburn Broken catchment.
- 85 people contributed 1,468hrs to control pest animals across 84,097ha of the Goulburn Broken catchment.
- 140Ha of revegetation was delivered with the assistance of 1,320 people and 4,024hrs of their time
- Our community groups and networks employed 6.7 FTE staff to assist in the support of Landcare and delivery of projects.
- 1,241 people attended 27 field days delivered by our Community NRM groups and networks.

### **Group Health**



### **Network Health**



Rolling along smoothly

Moving forward

Trail blazers

Struggling along with the same dedicated core

Just hanging on

### **Groups:** Gecko CLaN (60% Response) Burnt Creek Landcare Group 120 Gooram Landcare Group 135 Graytown-Costerfield Landcare group Not Supplied Longwood East Landcare Group Molyullah Tatong Landcare Group Sheep Pen Creek Land Management Group 52 Strathbogie Tableland Landcare Group 50 31 wanpool Landcare Group 140 Warby Range Landcare Group 52 Varrenbayne Boho Landcare Group arrawonga Urban Landcare Group 15 30 Balmattum Sheens Creek Landcare Group 16 Goomalibee Landcare Group

Goulburn Murray Landcare Network (35% Response)	
Arcadia and District	72
Bunbartha Kaarimba District Landcare Group	15
Girgarre/Stanhope Landcare Group	10
Goulburn Valley Tree Group	19
Katandra West Landcare Group	6
Koyuga Kanyapella Landcare Group	12
Undera Landcare Group	15
Echuca Landcare Group	17
Kyabram Urban Landcare Group	21
Strathallan Landcare Group	25
Wyuna Landcare Group	22
Cornella Implementation Committee	Not Supplied
Dhurringile & District Landcare Group	44

Nagambie Landcare Group

Hughes Creek Catchment Collaborative (0% Response)	
South West Goulburn Landcare Network (100% Response)	
Glenaroua Land Management Group	42
Nullavale Pyalong West Landcare Group	Not Supplied
Sunday Creek Dry Creek	37
Willowmavin Landcare Group	18
Reedy Creek Landcare Group	30
Tallarook Landcare Group	30

Upper Goulburn Landcare Network (60% Response)	
Flowerdale Environmental Work Engine	Not Supplied
Kinglake Landcare Group	22
Merton Landcare Group	53
Mt Pleasant Reserve Committee	12
Strath Creek Landcare Group	64
UT Creek Maintongoon Landcare Group	12
Yea River Catchment Group	42
Yea Wetlands Committee	70
Molesworth Rail Park Committee	30

Up2Us Landcare Alliance (100% Response)	
Ancona Valley Landcare Group	30
Delatite Landcare Group	Not Supplied
Howqua Valley Landcare group	31
Upper Broken River Landcare Group	31

### **Networks:**

Networks (91% Response)	
Broken Boosey CMN	560
Whroo Goldfields CMN	130
South West Goulburn Landcare Network	Not Supplied
Broken Catchment Landcare Network	Not Supplied
Lower Goulburn CMN	60
Up2Us Landcare	9
Strathbogie Ranges CMN	12
Hughes Creek Catchment Collaborative	255
Upper Goulburn Landcare Network	24

# Survey Participation

52





# Goulburn Broken Community Natural Resource Management

# **Annual Report 2010-11**

This is the fourth annual Goulburn Broken Community Natural Resource Management (NRM) report card. This report provides stakeholders, investors and the NRM community an overview of its achievements over a 12 month period.

Response to the survey is voluntary, this year 47 of our 91 groups (52%) and 10 of our 11 networks (91%) contributed information.

In 2010-11 the Goulburn Broken Catchment Management Authority (CMA) made a conscious decision to make the most of the services that Landcare has to offer, and incorporated Landcare support into the delivery of individual agency projects. This service delivery committed \$416,600 to be invested in the employment of 3.9 FTE facilitators across 6 Landcare networks. As a result of this investment, the networks and their affiliated groups were able to leverage a further \$1.872 million dollars to deliver a substantial onground works and education program.







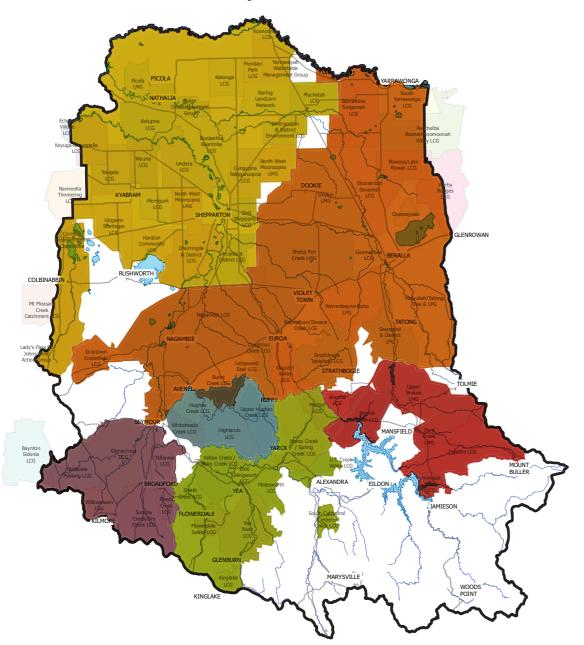




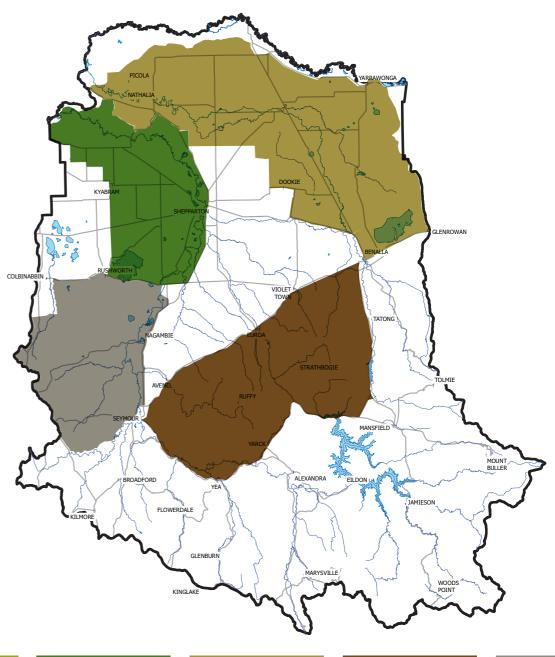


# Our Community Natural Resource Management Networks

## **Landcare Groups and Networks**



# **Conservation Management Networks**



### **Goulburn Murray Landcare Network**

Number of groups:

Staff: 0.4

\$ Leveraged:

Not Supplied

Highlights: Not Supplied

### **Gecko CLaN**

Number of groups:

25

Staff: 1.5

> \$ Leveraged: \$224,244

### Highlights:

- Pasture cropping
- 3.1km riparian fencing

### Up2Us Landcare Alliance

Number of groups:

Staff: 0.6

\$ Leveraged:

# \$93,750

- Highlights: Community engagement at local
- market Successful CfoC grant

### **South West Goulburn Landcare** Network

Number of groups:

Staff:

1.0

\$ Leveraged: \$391,500

### Highlights:

- Delivered Farm Blitz program
- Continued Fire Recovery program

### **Hughes Creek** Catchment Collaborative

Number of groups:

Staff: 0.4

\$ Leveraged: \$181,000

### Highlights:

- Ripped 36Ha rabbit warrens
- 10,000 seedlings planted

### **Upper Goulburn Landcare Network**

Number of groups: 15

Staff:

2.0

\$ Leveraged: \$580,515

### Highlights:

Delivered Fire Recovery program

### **Lower Goulburn** Conservation Management Network

Staff:

\$ Leveraged: \$20,600

### Highlights:

100 people attended first field day

### **Broken Boosey** Conservation Management Network

Staff: 0.5

\$ Leveraged: \$5,000

### Highlights:

- Fox control across 50,000Ha
- **Education activities** with 5,000 students

### Strathbogie Ranges Conservation Management Network

Staff: 0.7

\$ Leveraged: \$369,000

### Highlights:

- 100 participants at 4 field days
- Launch of website and blog

### Whroo Goldfields Conservation Management Network

Staff: 0.5

\$ Leveraged: \$6,800

### Highlights:

- Fox control across 30,000Ha
- Nestbox construction and monitoring project